

SW MI Non-Motorized Plan Focus: Kalamazoo County Connecting Communities One Trail At A Time

WELCOME

1. Sign in

2. Fill out a name tag

Kalamazoo County Non-Motorized Summit

Welcome – Marcy Hamilton, SWMPC and Paul Selden, Bike Friendly Kalamazoo

MDOT Non-Motorized Initiative – Cindy Krupp, MDOT

Non-Motorized Overview - Marcy Hamilton

Southwest Michigan Bikeway – Paul Selden, Chair Kalamazoo Region Bike Route Committee

Around the Room Discussion – Non-Motorized Activity

Break Out Session/Report Out - Everyone

Next Steps– Marcy Hamilton











<u>Regional Nonmotorized</u> <u>Plan – Primary Goals</u>

- Document the Existing and Proposed Network
- Identify Opportunities to Enhance
 Nonmotorized Transportation
- Help Prioritize Nonmotorized Investment
- Foster Cooperative Planning Across Municipal & County Boundaries and Continue to Coordinate These Efforts



Southwest Michigan Non-Motorized Transportation Plan 2011

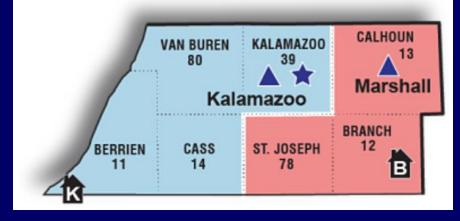
Connecting Communities: A Regional Vision for Non-Motorized Transportation in Southwest Michigan

(Allegan, Barry, Berrien, Branch, Calhoun, Cass, Kalamazoo, St, Joseph and Van Buren Counties)

Developed by the Southwest Michigan Planning Commission with funding from the Michigan Department of Transportation Southwest Michigan Road and Trail Bicycle Guide



liegan, Barry, Berrien, Branch, Calhoun, ass, Kalamazoo, St. Joseph, Van Buren





Upcoming Trainings

MDOT Advanced Training Wheels Bicycle Facility Design Training

One day classes: July 30, Detroit August 1, Ferndale



Advanced Training Wheels is a new educational 1-day course that will go in depth on factors to consider in choosing a bikeway facility design and mitigating frequent issues like transitions, intersections, etc. It is intended for people who have either already attended a prior Training Wheels class or are familiar with various newer bicycle facility types.

 Target Audience:
 Intended for those familiar with various newer bicycle facilities

 types.
 This course is for city, county, and MDOT managers, engineers, planners and other stakeholders that have either had the regular Training

 Wheels class V2.0 or are familiar with basic on road bicycle facility design and planning.

- Education Credits: Engineers may be eligible for 7.0 Continuing Education Credits. Planners may self-report up to 7.0 Certification Maintenance hours.
- Please Note: There will be a field class exercise, no bicycling. If special accommodations are required, notify us at (517) 335-4381 two weeks in advance. Dress appropriately as we will walk, rain or shine.
- National Experts: Toole Design Group
- Required Items: No required items; if possible, bring a laptop to upload & use Street Mix.
- Registration:
 FREE! Course provided by Michigan Department of Transportation.

 Please RSVP by July 12. Class location will be provided at confirmation.

Lunch and refreshments sponsored by Southeast Michigan Council of Governments (SEMCOG). Hosts – SEMCOG, City of Ferndale.

To register for class: https://www.research.net/r/RDJVKGV



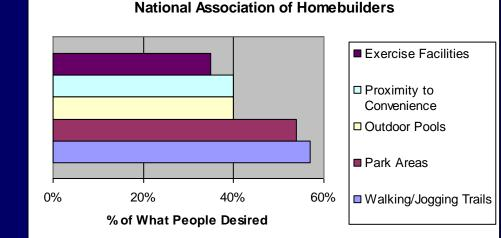
MDOT Training Wheels V2.0 On-Road Bicycle Facility Design Training One day classes: July 29, Detroit July 31, Ferndale

Training Wheels V2.0 is an updated educational 1-day course on the newest planning and design for on-road bicycle facilities. It consists of classroom instruction using state and national guidance, followed by an on-road bicycling segment. We will casually ride through downtown and analyze various types of accommodations for bicyclists such as separated or buffered bike lanes and roadway/bikeway design challenges.

Target Audience:	This course is for city, county, and MDOT managers, engineers, planners, elected officials, DDA staff, economic development staff, township officials, Chamber of Commerce and other stakeholders that can help educate people about on-road bicycle facilities.		
Education Credits:	Engineers may be eligible for 6.5 Continuing Education Credits. Planners may self-report up to 6.5 Certification Maintenance hours.		
Please Note:	Class is intended to accommodate bicyclists of all levels. If special accommodations are required, notify us at (517) 335-4381 two weeks in advance. Dress appropriately as we will bike, rain or shine.		
National Experts:	Toole Design Group		
Required Items:	Bike and helmet are required. Bikes for Detroit classes provided by MoGo. A limited number of bikes may be available for Ferndale.		
Registration:	FREE! Course provided by Michigan Department of Transportation. Please RSVP by July 12. Class location will be provided at confirmation. Class bicycle participation is limited to 25.		
	Lunch and refreshments sponsored by Southeast Michigan Council of Governments (SEMCOG University). Hosted with City of Ferndale.		
To register for May class: https://www.research.net/r/RDJVKGV			

Why Invest in Non-Motorized?

- Retains and Attracts Businesses, Young Adults and Families
- Increases Real Estate Values
- Promotes Tourism
- Increases Tax Revenue
- Encourages Physical Activity (health)
- Improves Safety



every one-point increase in the 100-point Walk Score scale is associated with an increase in home value of \$500 - \$3,000.

In most metro areas studied,

Bicycling in MICHIGAN



Population: 9,897,264

Total annual economic impact of bicycling

\$668 million

Bicycling retail revenue

Total annual spending associated with bicycling events and vacations in Michigan

\$38 million

People employed by bicycling industry: 796

*******************	******************		ATT \$ \$ \$ \$ \$ \$ \$ \$ \$ \$ \$ \$ \$ \$ \$ \$ \$ \$


*****************		*****************	*****************
	1	*****************	
	******************	ARABARARARARARARARARA	ARABARARARARARARARARA

		ANALASIA SALASA S	

*****************	*****************	*****************	

	1		
	*****************	*****************	**************

Key barriers to bicycling



Bicycle Friendly™ State Rank **#14**

Residents who place an annual value of at least \$100 on the ability to use bicycle infrastructure

39%

Households that reported that someone in their home used a bike for transportation in the last year

Bicyclist

Bicyclists who commute by bicycle at least twice a week

4%

Residents who participated in a bicycling event or bicycleoriented vacation in Michigan in the past year

Top primary bicycle types



Study funded by **MDOT**

For more information contact Josh DeBruyn, MDOT Bicycle and Pedestrian Coordinator at debruynj@michigan.gov

Define Non-Motorized

- Non-Motorized Travel

 Biking, Walking
- Users
 - -Families
 - School Children
 - -Commuters
 - -Carless





- elderly, disabled, low income, by choice
- -Long Distance Riders





7-County Non-Motorized Plan Focus: Kalamazoo County Connecting Communities One Trail At A Time

Southwestern Michigan Bicycle Travel Information



COUNTIES OF Berrien, Cass, Van Buren, Allegan, Barry Calhoun, St. Joseph, Kalamazoo, Branch

Southwest Michigan Non-Motorized Transportation Plan – 2019



Berrien, Branch, Calhoun, Cass, Kalamazoo, St. Joseph, and Van Buren Counties



Developed by the Southwest Michigan Planning Commission with funding from the Michigan Department of Transportation



What Is The Scope?



- Transportation Focus MDOT Funding

 biking and pedestrian facilities
- Scale 7 counties

 Cannot show everything!

Focus on Regional Connections

 Local plans/projects that tie
 into regional efforts



On Road Facilities –Paved Shoulder (4 foot minimum)

Bike Lane(5 foot minimum)

-Shared Lane Marking/Sharrow





Off Road Facilities

(10 foot minimum)



-Shared Use Path Improved – paved or crushed fines Unimproved – gravel or dirt

- Side Path



Southwest Michigan Bikeway

- Paul Selden
- Chair, Kalamazoo Region Bike Route
 Committee



Break Out Session Goals



1. Review accuracy of non-motorized facilities

2. Give input on desired/planned nonmotorized facilities

3. Prioritize Facilities

Marking on Your Maps

Existing Facilities

Shared Use or Side Path – BLUE

- Paved Shoulder/Bike Lane - BLACK

Planned or Desired Facilities

- On Road - PURPLE

– Off Road – GREEN

PRIORITY – ORANGE



What's Next?

Public input sessions will be held in the remaining counties

- SWMPC will put information into a GIS
- Analyze gaps
- Finalize regional priorities

 You can track progress on the website: <u>https://www.swmpc.org/nonmortorizedmap.asp</u>

Thank You

